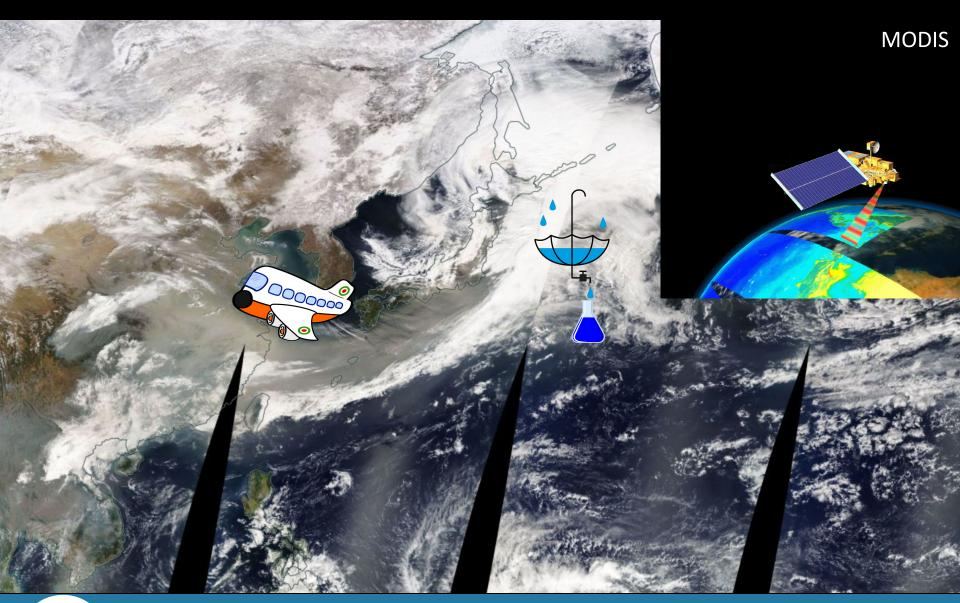
What makes an atmospheric river dusty?

Kara Voss

Dr. Leah Campbell

Dr. Amato Evan

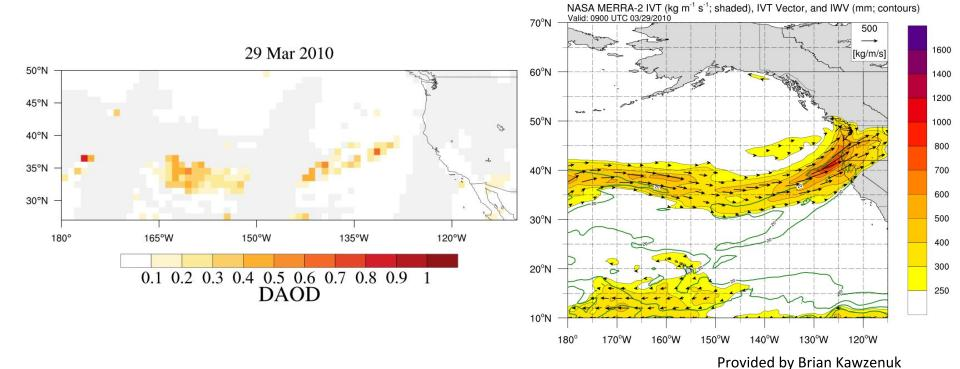
Dr. Marty Ralph





Center for Western Weather and Water Extremes

Case study of a dusty AR March 29, 2010



10 days earlier ...

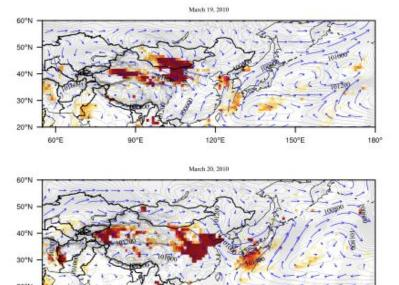


Sandstorm shrouds Beijing in dust

Beijing has been shrouded in orange dust as a strong sandstorm blew hundreds of miles from drought-struck northern China to the nation's capital.



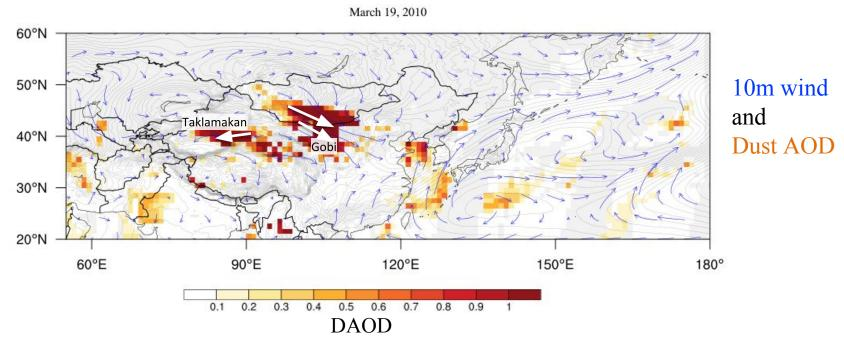




120°E

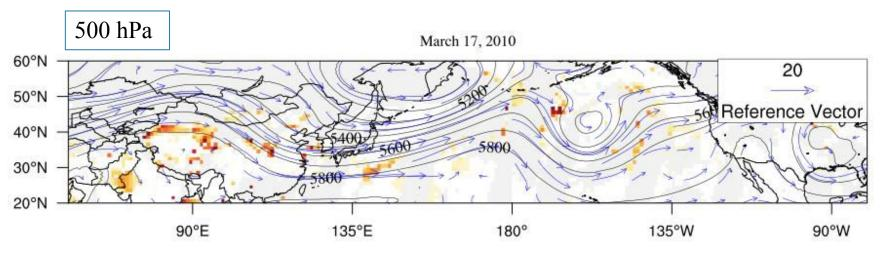
150°E

Source region



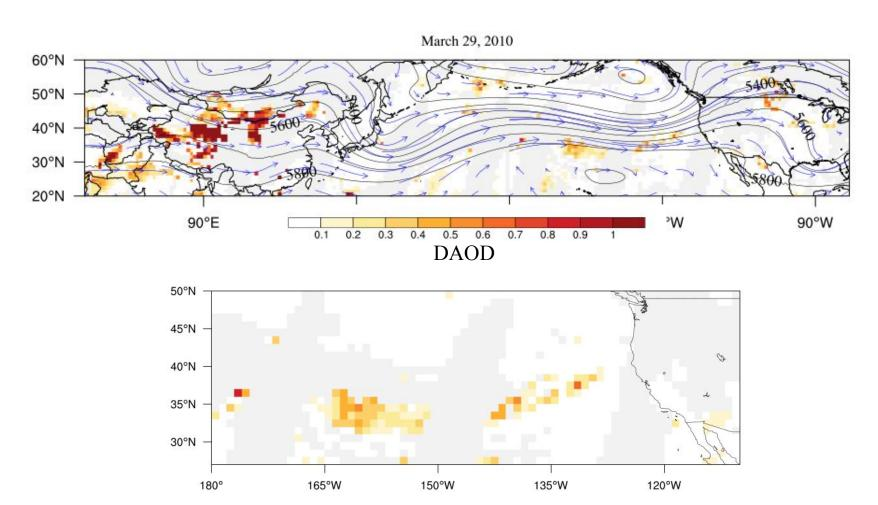
- ✓ Enhanced easterly winds over the Taklamakan
- ✓ Enhanced north-westerly winds over Mongolia/ Gobi desert

Prior to AR landfall at ARO





AR landfall at ARO



Can we see the dust?

Yes

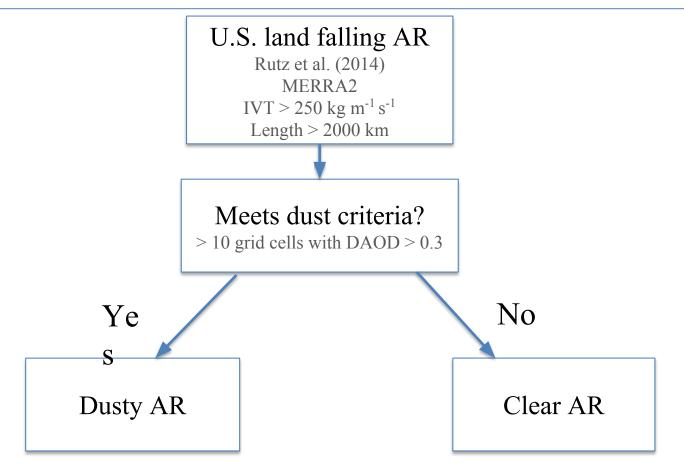
Now what can we learn from it?

Seasonality?

Long term trend?

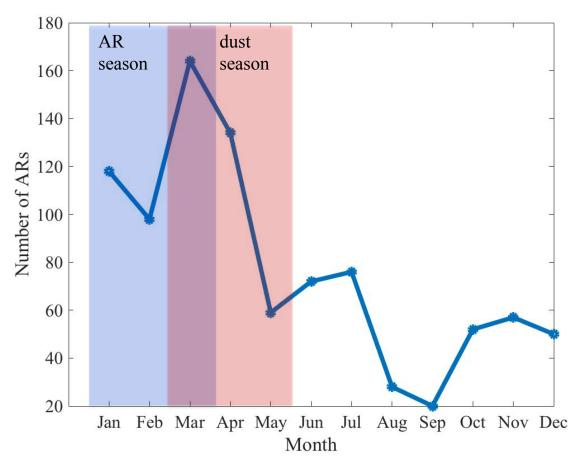
Associated synoptic conditions?

Initial study

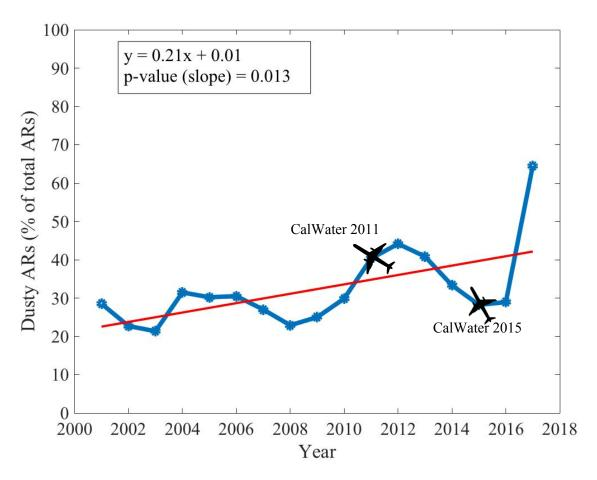


The number of dusty AR days peaks in March and April

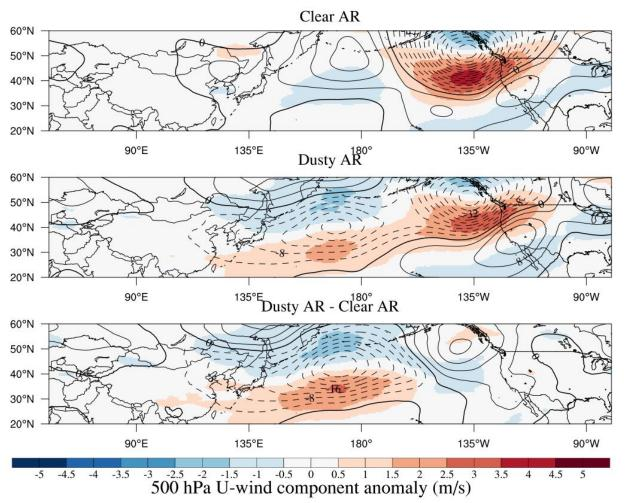
. . .



The frequency of dusty AR days has been increasing...

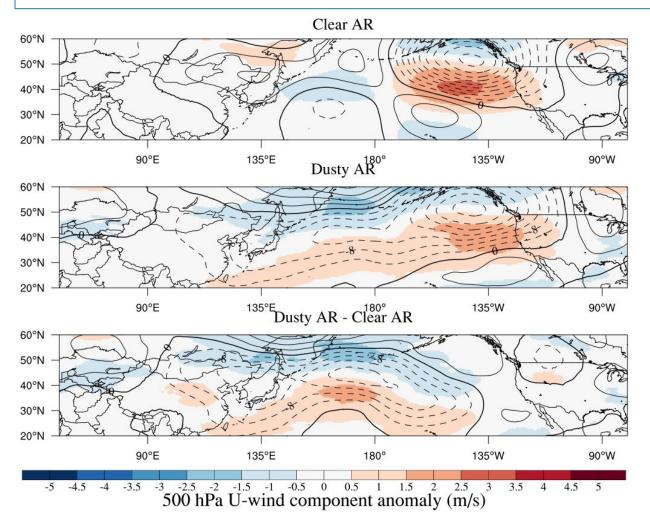


Day of AR landfall



Zonal wind anomaly (colored) and geopotential height anomaly (lines)

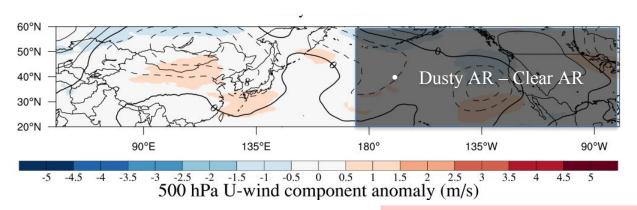
2 days prior to AR landfall



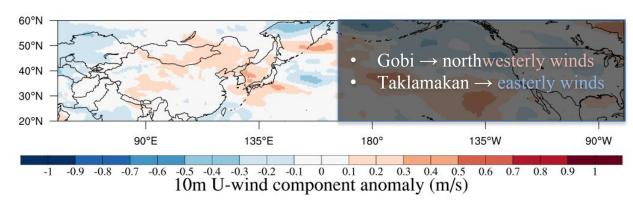
Zonal wind anomaly (colored) and geopotential height anomaly (lines)

8 days prior to AR landfall

500 hPa geopotential height and U-wind anomaly



10m U-wind anomaly



Dust AOD -- a new tool to track dusty ECs and ARs

Dusty ARs peak in March

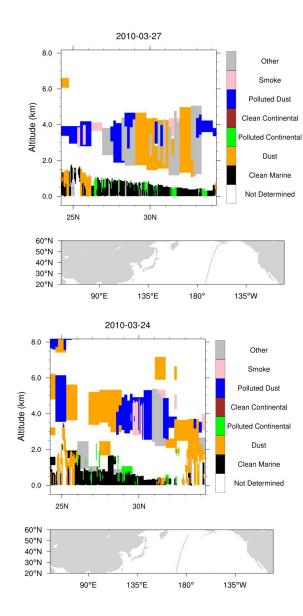
Dusty AR **frequency seems to be increasing** — mostly in March

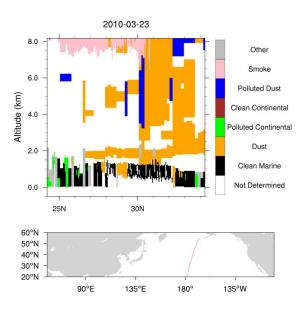
Dusty ARs have a low anomaly in the western Pacific and enhanced westerly wind near 30°N

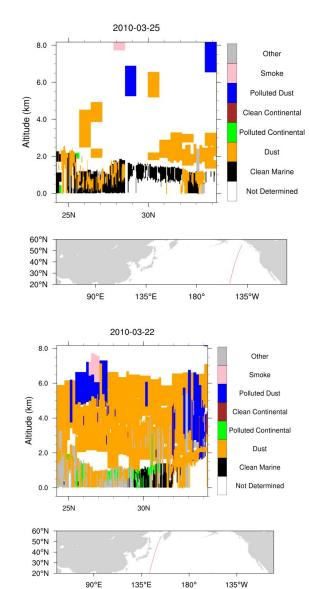




Center for Western Weather and Water Extremes









Dust AOD over ocean

$$f = f_{an}\tau_{an} + f_{ma}\tau_{ma} +$$







Terra MODIS Climatological

$$\tau_{dust} = \frac{AOT(f_{an} - FMF) - (f_{an} - f_{mar})\tau_{mar}}{f_{an} - f_{dust}}$$

$$\tau_{mar} = 0.007U + 0.02$$

$$f_{an} - f_{dust}$$

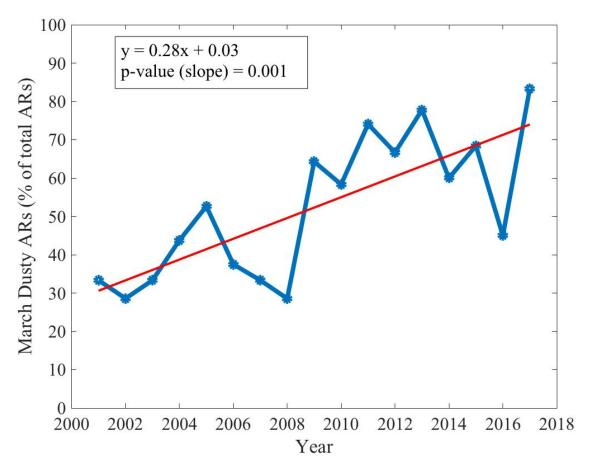
MERRA2 surface wind speed

Kaufman et al. (2005)

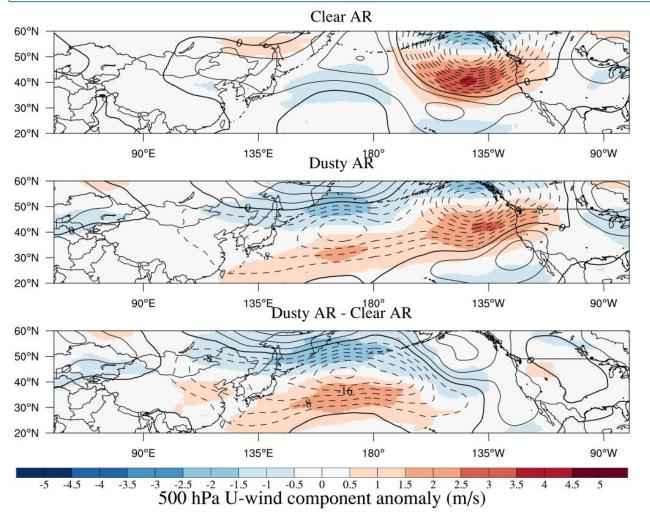
 AOD/τ : aerosol optical depth FMF/ f = fine mode fraction



Trend in dusty AR frequency is mostly due to increases in March ...

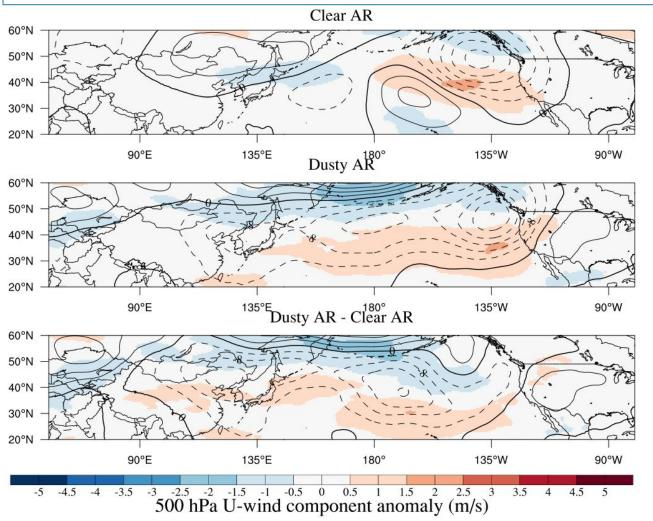


1 day prior to AR landfall



Zonal wind anomaly (colored) and geopotential height anomaly (lines)

4 days prior to AR landfall



Zonal wind anomaly (colored) and geopotential height anomaly (lines)

Datasets used

Dust AOD

- Resolution: 1° x 1°
- Based on MODIS AOD
- Dust detection over land based on optical properties
 - Single scattering albedo (SSA)
 - Angstrom exponent (AE)
- Dust detection over land = total
 AOD marine AOD anthropogenic & biomass burning
- No retrievals through clouds
- Probably will not detect heavily polluted dust

Meteorological

- MERRA2 reanalysis
- Resolution: 0.5° latitude x 0.625° longitude
- Geopotential height (500, 850hPa)
- Wind speed (10m, 500 hPa, 850 hPa)
- Integrated vapor transport (IVT) and Integrated water vapor (IWV)
- MODIS visible satellite imagery