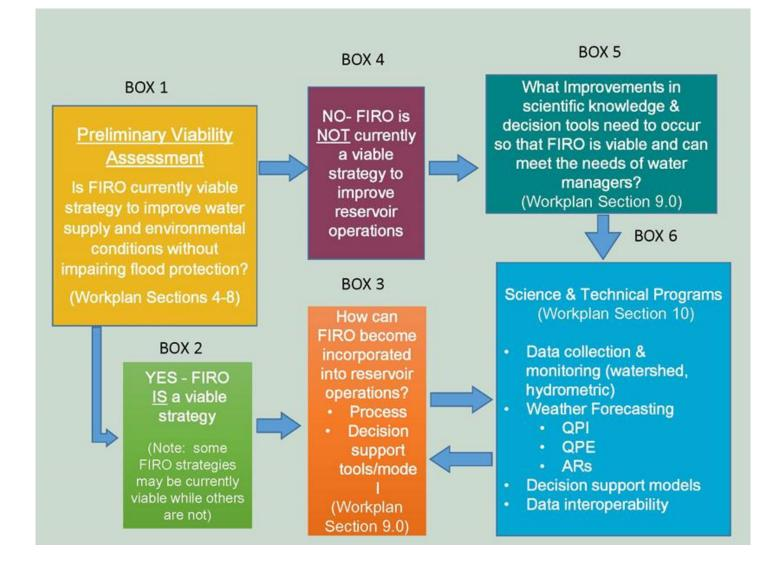
Preliminary Viability Assessment (PVA) for Lake Mendocino Forecast Informed Reservoir Operations (FIRO)

> Rob Hartman Consultant to SCWA and CW3E May 30, 2017

## Why Conduct a PVA?



## Key Questions for the PVA

- 1. If FIRO is implemented, will operation improve reliability in meeting water management objectives and ability to meet environmental flow requirements, and to what extent?
- 2. If FIRO is implemented, will operation adversely affect flood risk management in the system? If so, where and to what extent can that be mitigated?
- 3. What meteorological and hydrological forecast skill is required to enable FIRO to be implemented? Is current forecast skill for landfalling ARs (and their associated heavy precipitation and runoff) and other extreme precipitation events adequate to support FIRO, and what improvements would be needed to enable full implementation of FIRO for Lake Mendocino?

#### PVA Approach

The PRELIMINARY Viability Assessment was *not* designed to be comprehensive and conclusive.

The goal was/is to establish (to the satisfaction of the steering committee and the funding agencies) whether or not the strategy has merit for Lake Mendocino worthy of further pursuit.

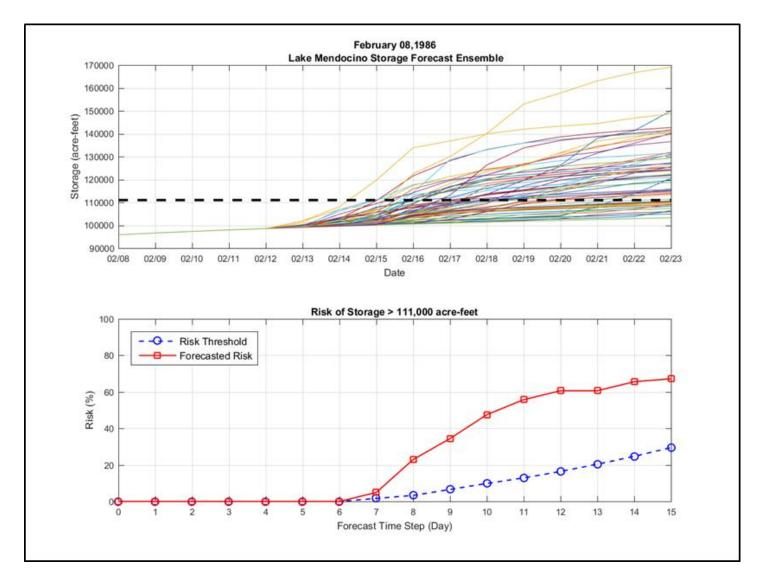
## **PVA** Components

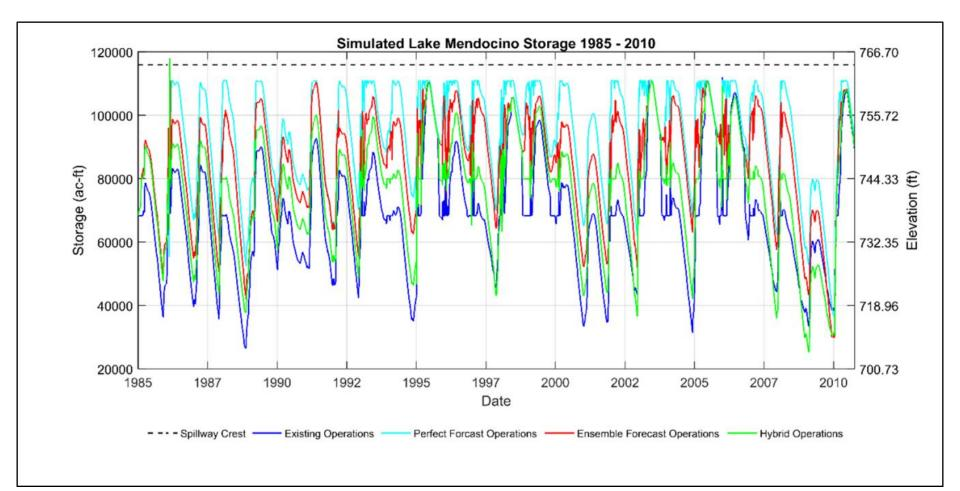
- A study by SCWA to assess if explicit use of forecasts can yield improved water supply reliability without impacting flood mitigation
- A study by USACE HEC to assess if using forecasts leads to compromised flood risk objectives
- A series of studies by CW3E to assess existing forecasts and their suitability for use in FIRO assessments

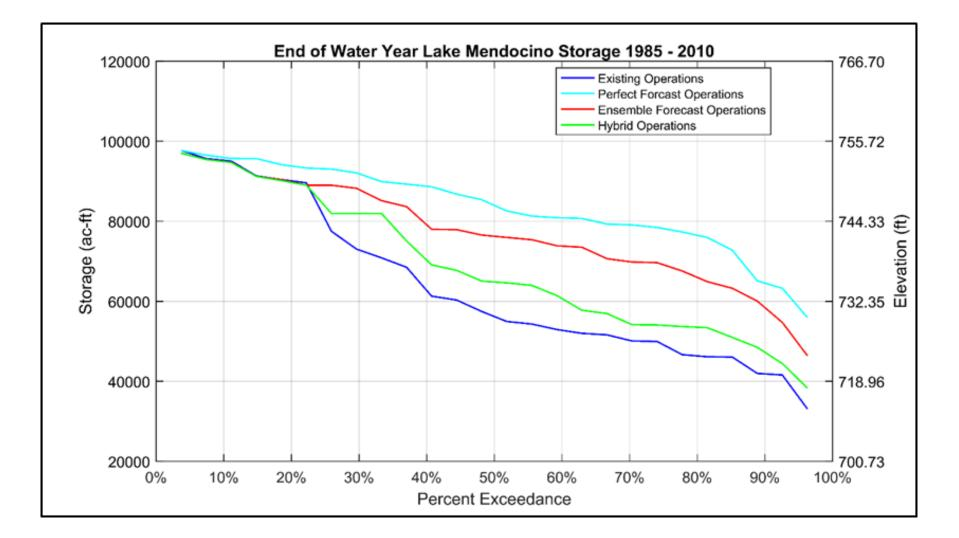
# SCWA Experimental Design

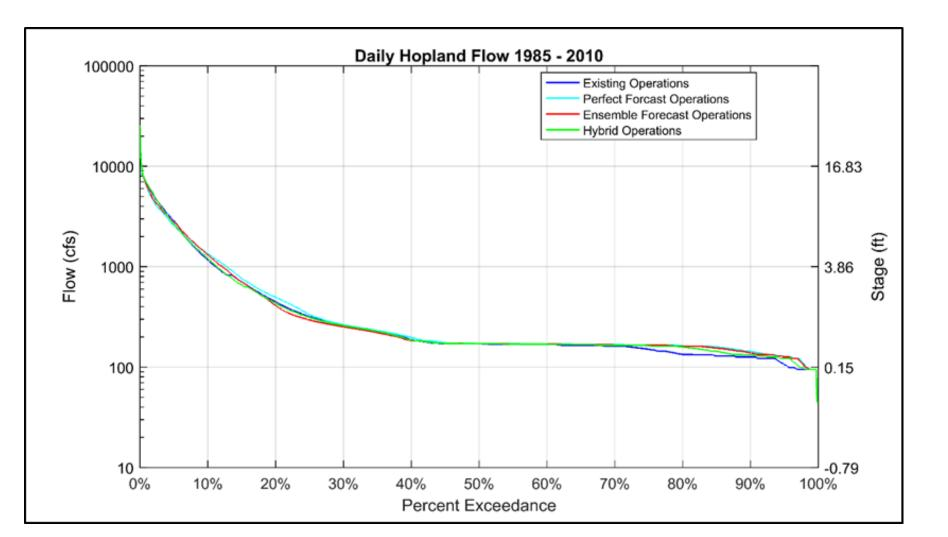
- Daily time step MATLAB model
- Considers release restrictions, rate of change limits, downstream controls and objectives
- Run in 4 modes
  - Existing (rule curve) operations
  - Perfect forecast assumption
  - Ensemble Forecast Operations (EFO)
  - Hybrid EFO with elevated mid-winter conservation storage
- EFO and Hybrid EFO
  - Mitigate "risk" of reaching 111 KAF storage in Lake Menocino
  - Leverages 1985-2010 HEFS reforecast of inflow and ds locals (15-day)

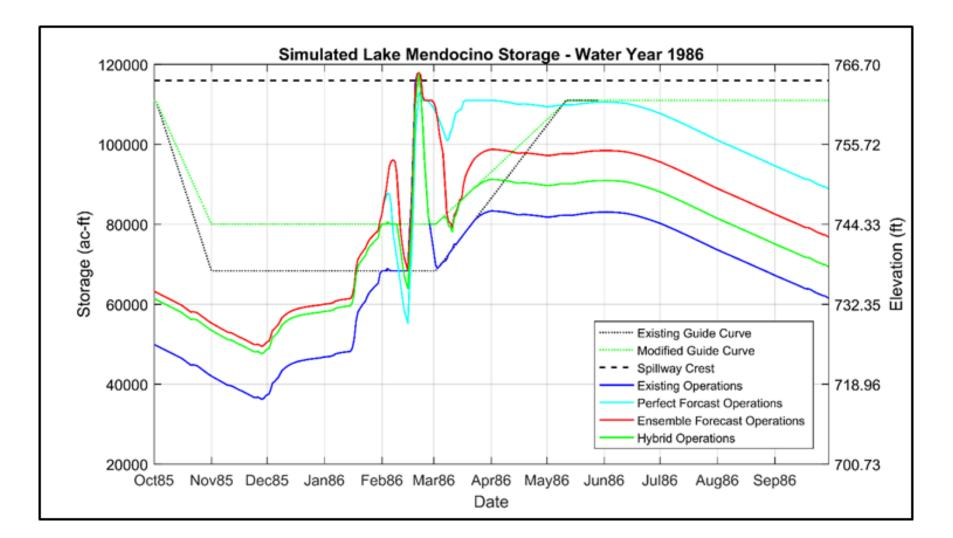
#### SCWA EFO Process











# HEC Experimental Design

- Assess
  - Flood hazard (frequency and magnitude of flows)
  - Performance of CVD to reduce flood hazard
  - Consequence (damages) of excessive flows
- System Modeling
  - HEC HMS (watershed response)
  - HEC ResSim (reservoir operations)
  - HEC RAS (routing)
  - HEC FIA (risk analysis and impacts)
- Rainfall sequences
  - Statistically derived
  - Historical (1950-2010)

# HEC Experimental Design

- Metrics
  - Average Annual Damage (AAD)
  - Expected Annual Damage (EAD)
  - WSEL and flow at CVD and downstream locations (stage frequency curves)
  - Available CVD storage for conservation
- Alternatives Considered
  - Existing operations
  - Encroach Perfect Forecasts
  - EncroachWIF Imperfect Forecasts
  - Combined hybrid operations

## **HEC Experimental Design**

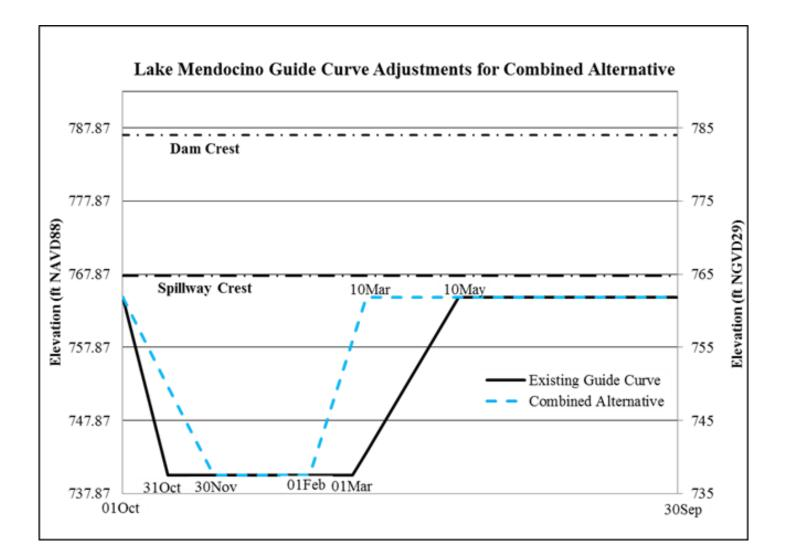


Table 10. Summary of flood risk assessment results

	POR compute (60 years, 1951-2010)		FRA compute (5,000 events)		
Alternative (1)	AAD (\$ million) (2)	Increase in AAD from existing <sup>1</sup> (\$ million) (3)	EAD (\$ million) (4)	Increase in EAD from existing <sup>2</sup> (\$ million) (5)	
Existing Conditions	6.10	—	10.40	—	
Combined (complex, perfect forecast)	6.10	0	10.40	0	
Encroach (simple, perfect forecast)	6.10	0	10.50	0.10	
EncroachWIF (simple, imperfect forecast)	6.10	0	10.50	0.10	

1. Increase = FIRO alternative - Existing Condition.

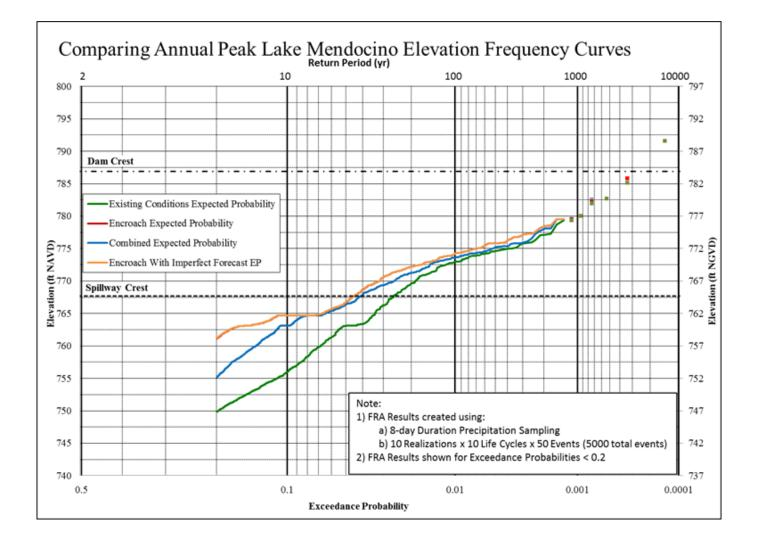


Table 12. Comparison of spillway flow durations for 1951-2010 simulations

Alternative (1)	Total hours of spillway flow (2)	Maximum level (NAVD ft) (3)	Maximum level (NGVD <u>ft</u> ) (4)
Existing Conditions	204	771.79	768.92
Combined (complex, perfect forecast)	180	771.74	768.87
Encroach (simple, perfect forecast)	324	773.85	770.98
EncroachWIE (simple, imperfect forecast)	324	774.00	771.13

Table 13. Comparison of key frequencies at Russian River near Hopland gage - USGS 11462500/NWS HOPC1/RM 84.78

	Event with 1% ACE			
Alternative (1)	Discharge (cfs) (2)	WSEL (NAVD ft) (3)	Gage height (ft) (4)	AEP of flood stage (Gage 21.00/ NAVD 521.46 ft) (5)
Existing Conditions	66,200	531.74	31.28	0.509
Combined (complex, perfect forecast)	66,300	531.75	31.29	0.509
Encroach (simple, perfect forecast)	66,300	531.75	31.29	0.506
EncroachWIF (simple, imperfect forecast)	66,300	531.75	31.29	0.509

Table 16. Hopland rule compliance comparison	

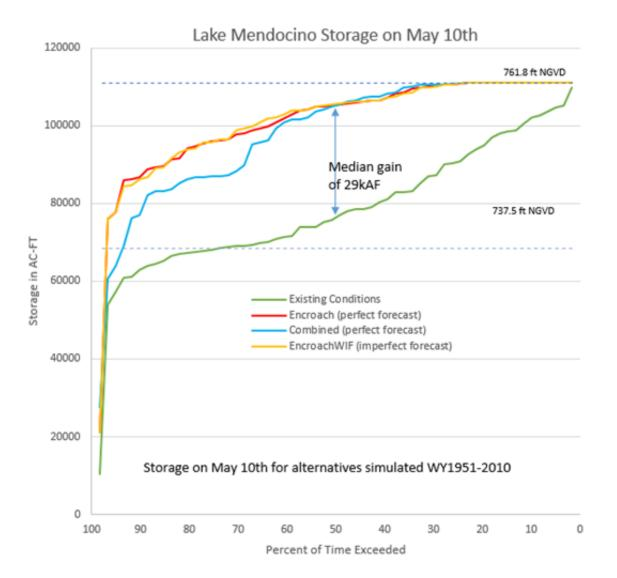
Alternative (1)	Hours with flow greater than 8,000 cfs (60-year simulation, 1951-2010) (2)
Existing Conditions	3,828
Encroach (simple, perfect forecast)	3,438
Combined (complex, perfect forecast)	3,552
EncroachWIF (simple, imperfect forecast)	3,522

Table 14. Comparison of key frequencies at Russian River near Healdsburg
gage - USGS 11464000/NWS HEAC1/RM 35.42

	Event with 1% ACE			
Alternative (1)	Discharge (cfs) (2)	WSEL (NAVD ft) (3)	Gage height (ft) (4)	AEP of flood stage (Gage 23.00/ NAVD 102.87 ft) (5)
Existing Conditions	118,600	108.18	28.31	0.052
Combined (complex, perfect forecast)	118,600	108.18	28.31	0.052
Encroach (simple, perfect forecast)	118,600	108.18	28.31	0.052
EncroachWIF (simple, imperfect forecast)	118,600	108.18	28.31	0.052

Table 15. Comparison of key frequencies at Russian River near Guerneville ((Hacienda) gage - USGS 11467000/NWS RIOC1/RM 21.29

	Even			
Alternative (1)	Discharge (cfs) (2)	WSEL (NAVD ft) (3)	Gage height (ft) (4)	AEP of action stage (Gage 31.00/ NAVD 54.02) (5)
Existing Conditions	120,100	72.76	49.74	-
Combined (complex, perfect forecast)	120,000	72.76	49.74	-
Encroach (simple, perfect forecast)	120,500	72.78	49.76	-
EncroachWIE (simple, imperfect forecast)	120,500	72.78	49.76	-



# CW3E Inquiries

- 1. What is the required forecast lead time?
- 2. What are the forecast requirements for extreme rainfall events?
- 3. What is the current forecast skill level for rainfall that has an impact on Lake Mendocino operation?
- 4. What is the current skill in forecasting no significant rainfall (AR landfall)?
- 5. Will current streamflow forecasts support FIRO for Lake Mendocino?

## CW3E Inquiries

- 6. Are the ensemble precipitation forecasts suitable for testing and evaluating FIRO strategies as SCWA did?
- 7. How important are extreme rainfall events to annual precipitation in the Russian River watershed?
- 8. What is the relationship of upslope water vapor flux and rainfall for land-falling ARs?
- 9. What is the impact of frontal waves along ARs on flood forecasting in the Russian River Basin?

### CW3E Results

- Detailed analysis provided in PVA Appendix 3.
- Bottom line...
  - Existing forecasts (precipitation and streamflow are skillful and suitable for assessing FIRO alternatives
  - Forecast skill for low-frequency, high intensity AR events is lower and requires additional research
  - Skill is best for forecasting extended dry periods

# Preliminary Conclusions

- 1. Elements of FIRO are currently viable, and can improve reliability in meeting water management objectives and ecosystem conditions without impairing flood protection
- 2. Major deviation requests should be developed and submitted to USACE for consideration for winter 2017/18 and beyond
- 3. Additional improvements in forecast skill have the potential to further enhance reservoir operations
- 4. Research into integrated hydrometeorological modeling and monitoring with incorporation into decision support systems is required to realize the full potential of FIRO including for enhanced reliability in meeting water management objectives, flood mitigation, and ecosystem services

#### **PVA** Status

- Draft has been reviewed by the LM Steering Committee
- Comments from 2 of 3 External Reviewers have been received
- Final report is expected before the FIRO Workshop this summer

# Anticipated Next Steps

- Project team will pivot toward a "Full Viability Assessment"
- Task groups
  - Deviations and policy
  - Modeling (refinements of SCWA model)
  - Science
  - Communications