Latest Update on Four Corners Storm

Updated: 15 October 2024

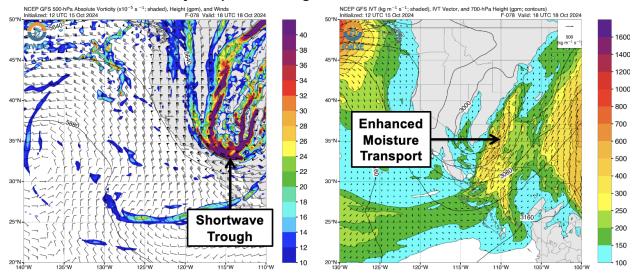
An upper-level shortwave trough is forecast to bring precipitation to much of the Four Corners region later this week into this weekend.

Forecast Highlights:

- An upper-level shortwave over the Northeast Pacific Ocean is forecast to deepen and propagate southeastward over the next several days, with widespread precipitation expected over the interior western US starting on Thu 17 Oct and continuing through Sat 19 Oct.
- As the trough deepens, strengthening southerly flow will facilitate the development of a corridor of enhanced moisture transport over the Colorado River Basin.
- South-to-southwesterly oriented moisture transport will likely support orographic enhancement of precipitation in the Uinta Mountains in northeastern UT and the San Juan Mountains in southwestern CO.
- Precipitation could linger into Sun 20 Oct in southwestern CO as the shortwave trough becomes cut off from the main flow and stagnates over the region.
- The NCEP Global Ensemble Forecast System (GEFS) control run is forecasting an AR1 over southwestern CO based on a version of the Ralph et al. 2019 AR Scale that has been adapted to the interior western US.
- AR conditions (IVT $\ge 100 \text{ kg m}^{-1} \text{ s}^{-1}$) at this location are forecast to develop on Wed 16 Oct and potentially last into Sat 19 Oct (> 48 hours).
- During the next 7 days, the Weather Prediction Center (WPC) is forecasting 2–5 inches of precipitation in the San Juan Mountains, 1–3 inches of precipitation in the Uinta Mountains, and 0.5–1.5 inches of precipitation elsewhere in the Upper Colorado River Basin.
- The WPC is forecasting 1.9 inches of mean areal precipitation in the Upper San Juan Watershed, which is nearly 10% of the normal annual precipitation.
- Per NWS Grand Junction, there is also potential for accumulating snowfall in the highest elevations of the Uinta and San Juan Mountains.
- The WPC is showing a 40–60% likelihood of **moderate** winter storm impacts in the San Juan Mountains Fri 18 Oct into Sat 19 Oct due to the potential for heavy snow.

Stay alert to official NWS forecasts, watches, and warnings at weather.gov and follow guidance from local emergency management officials

GFS 500-hPa Vorticity/Geopotential Height and IVT Forecasts: Valid 11 AM PT 18 Oct



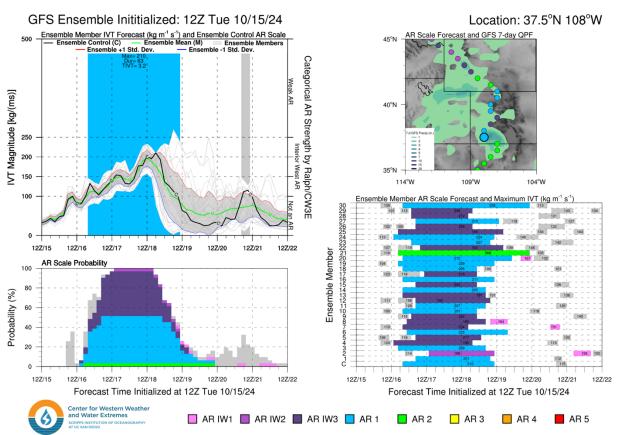
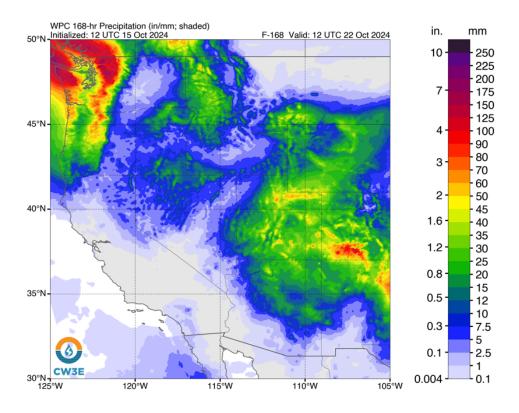
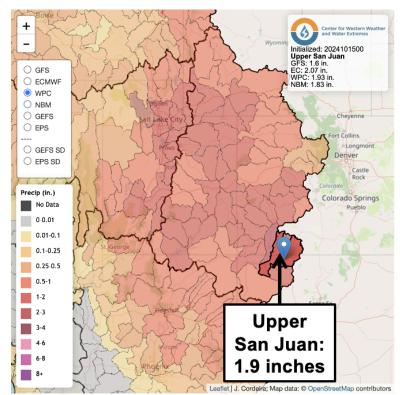
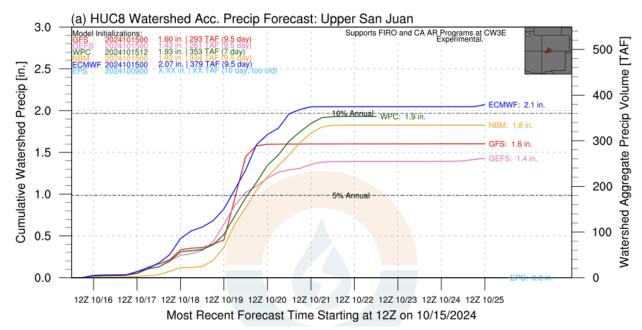


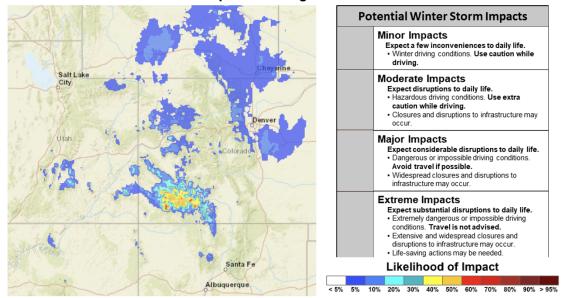
Image created: 18 UTC 10/15/2024







Probabilistic Winter Storm Severity Index (Moderate Impacts) Valid: 24-h period ending 5 AM PT 19 Oct



Source: NOAA/NWS Weather Prediction Center

Additional Considerations:

• Visit cbrfc.noaa.gov/ for specific river and stream forecasts and weather.gov/ for point specific watches, warnings, and forecasts.

In-depth AR forecasts products can be found here: https://cw3e.ucsd.edu/iwv-and-ivt-forecasts/

Update by C. Castellano clcastellano@ucsd.edu